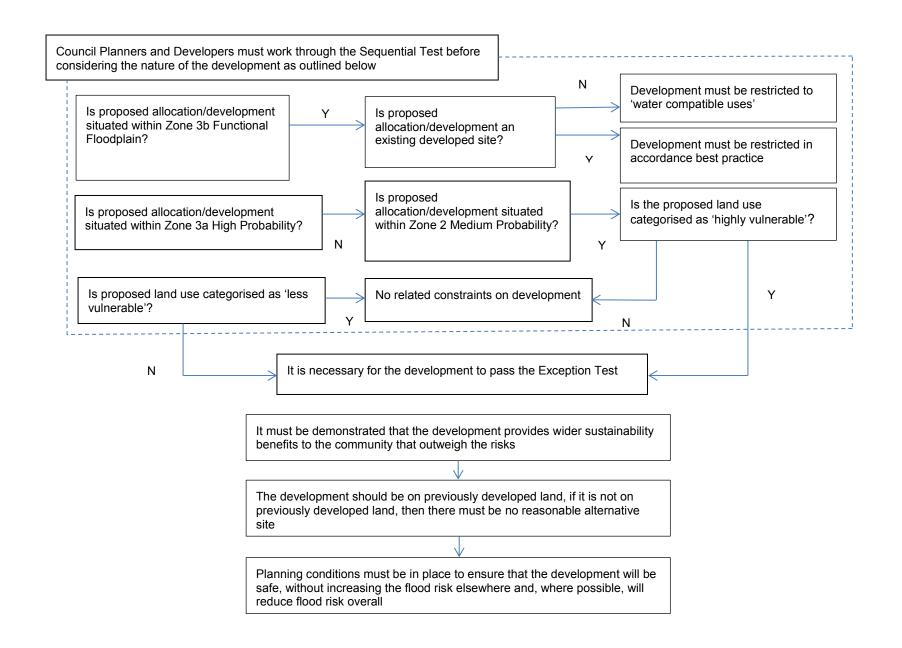
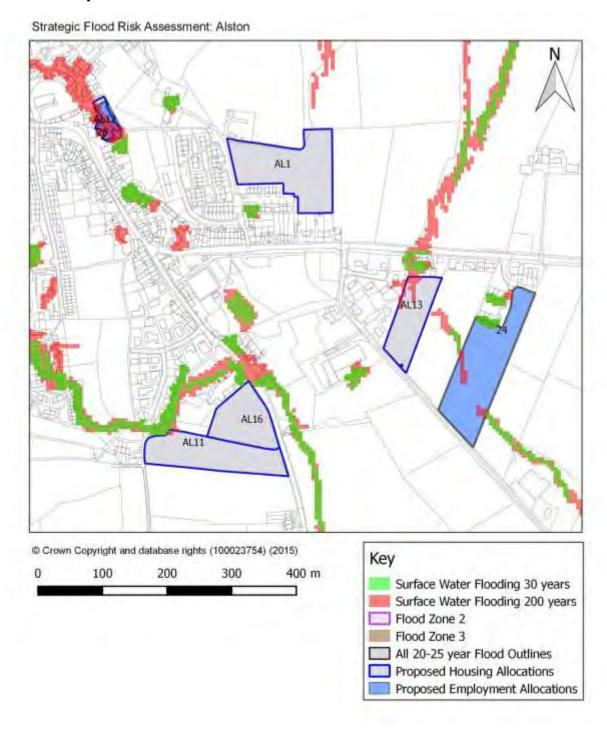
# Appendix A Eden District Council SFRA User Guide

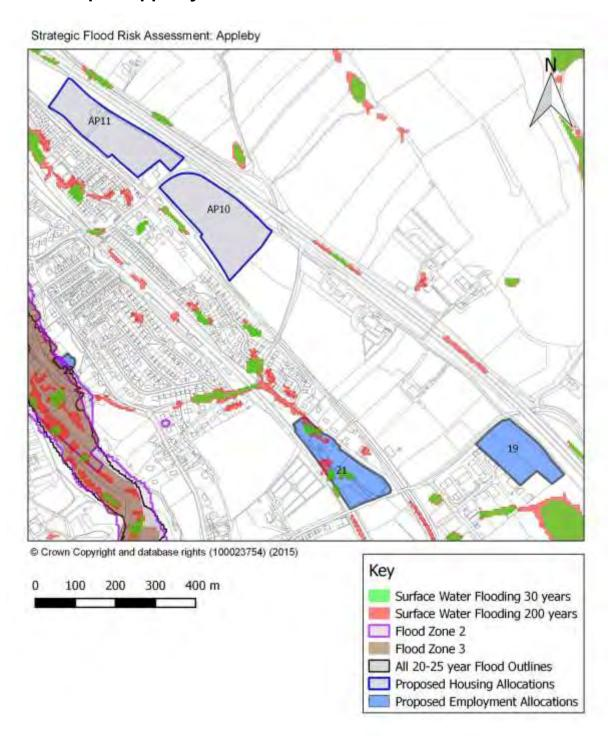


# Appendix B Proposed Site Allocations Assessments

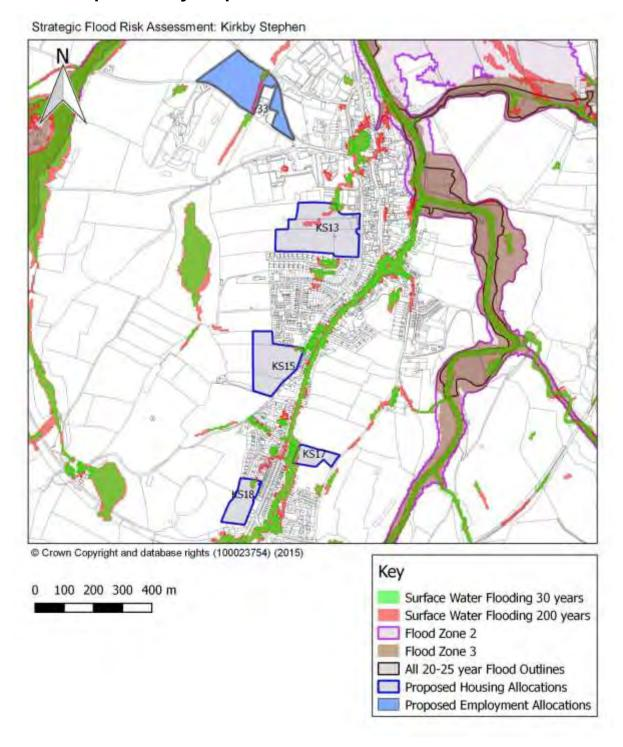
#### Flood Maps - Alston Sites



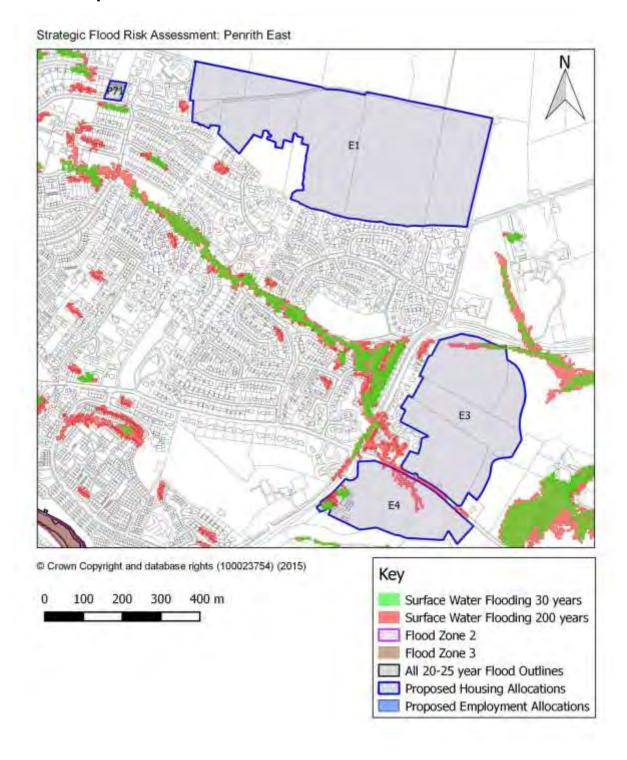
#### Flood Maps - Appleby Sites



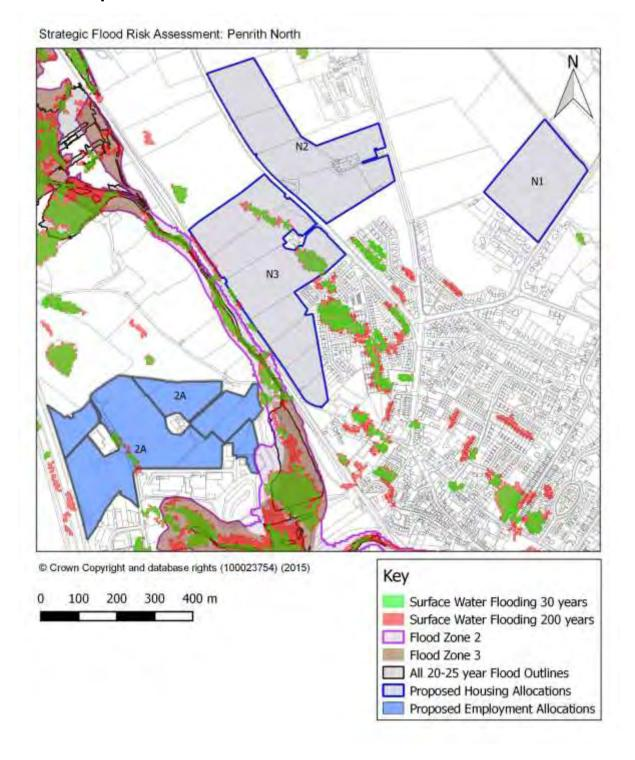
#### Flood Maps - Kirkby Stephen Sites



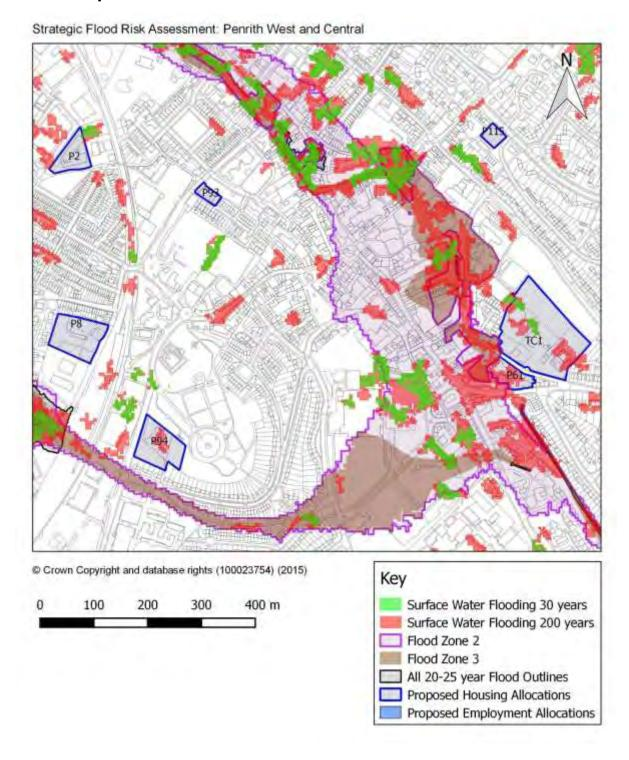
#### Flood Maps - Penrith East Sites



#### Flood Maps - Penrith North Sites

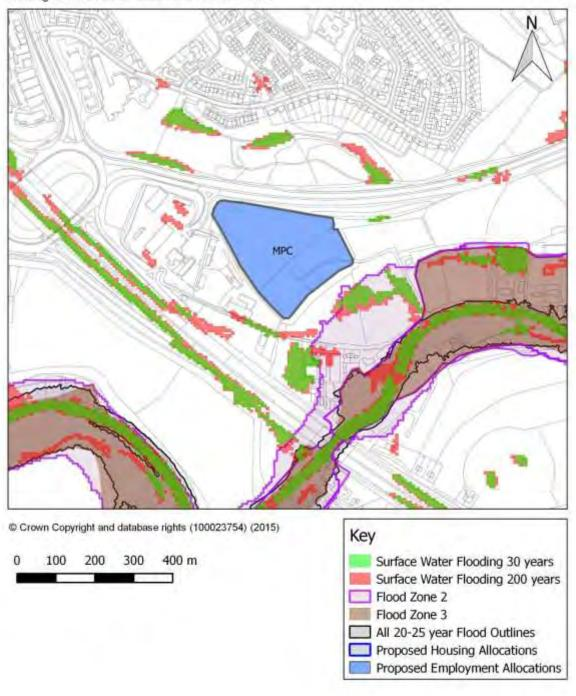


#### Flood Maps - Penrith West and Central Sites



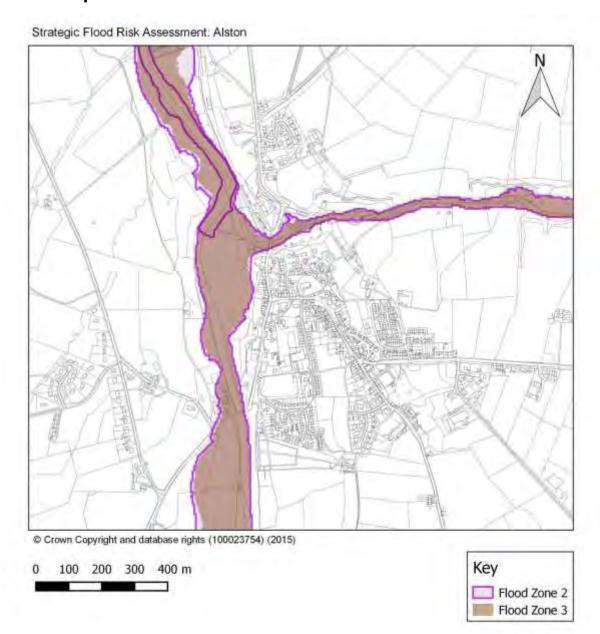
#### Flood Maps - Penrith South Sites



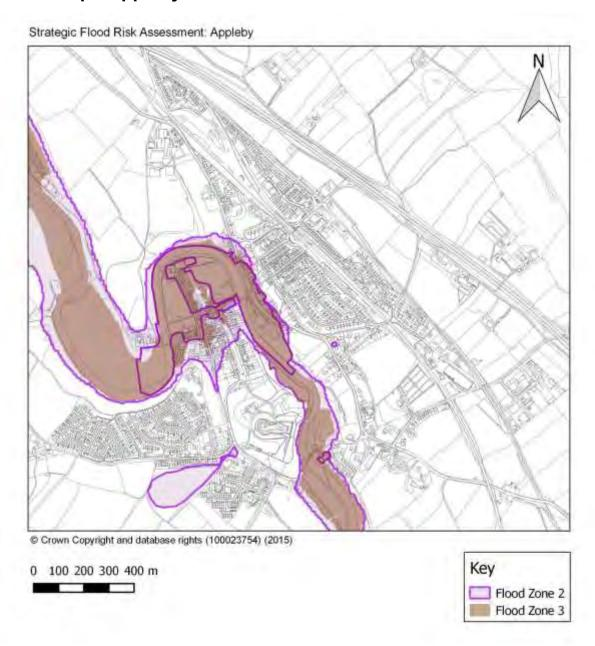


# **Appendix C Flood Maps for Key Services Centres and Hubs**

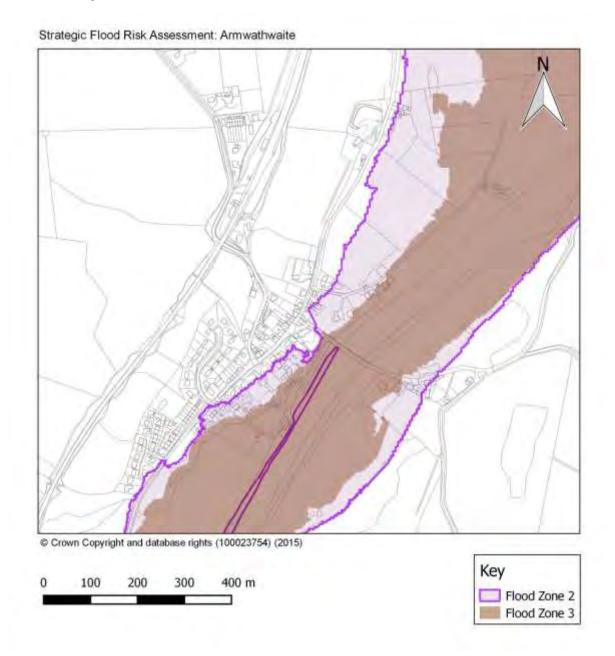
#### Flood Map - Alston



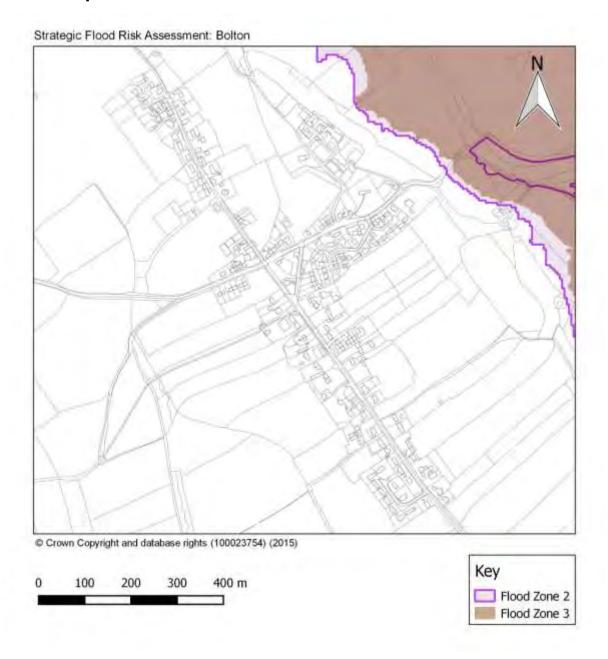
#### Flood Map - Appleby



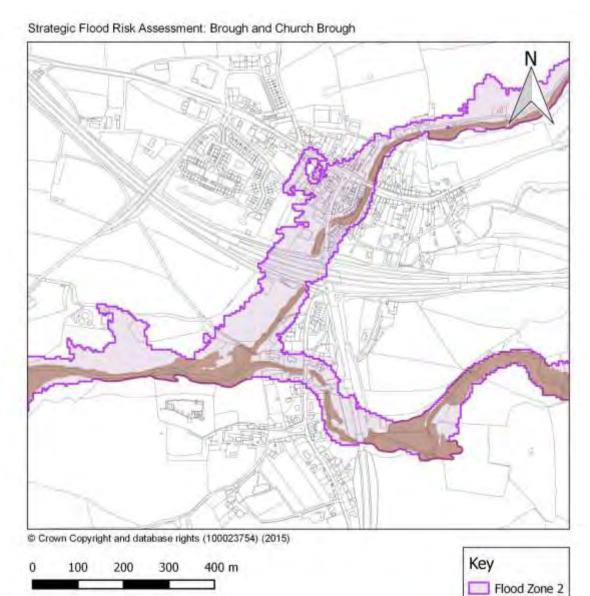
# Flood Map - Armathwaite



#### Flood Map - Bolton



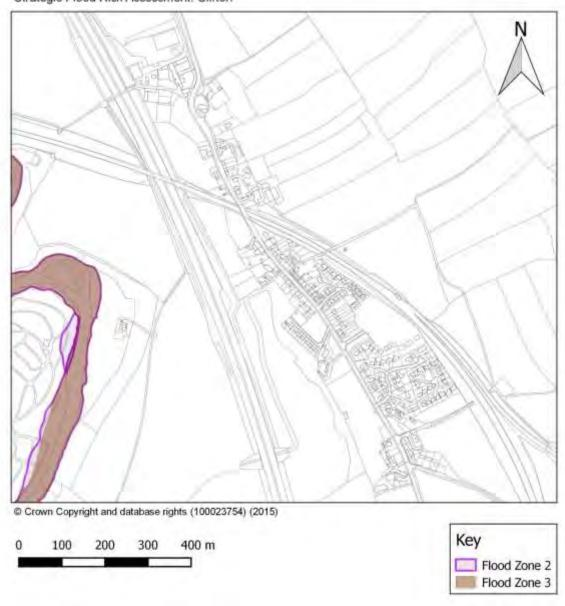
#### Flood Map - Brough and Church Brough



Flood Zone 3

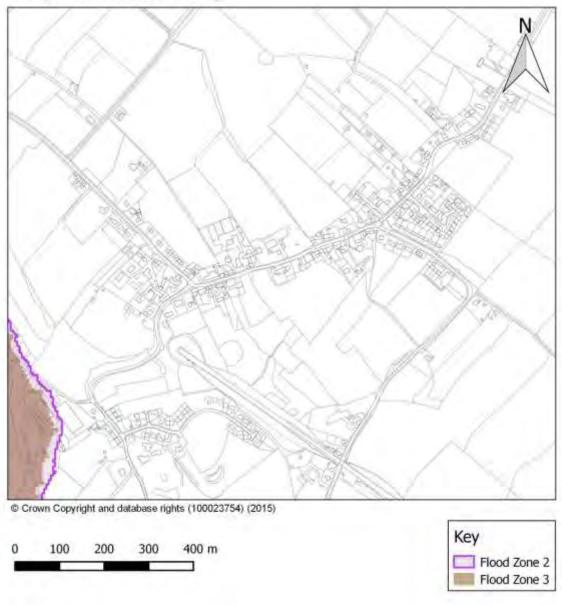
# Flood Map - Clifton





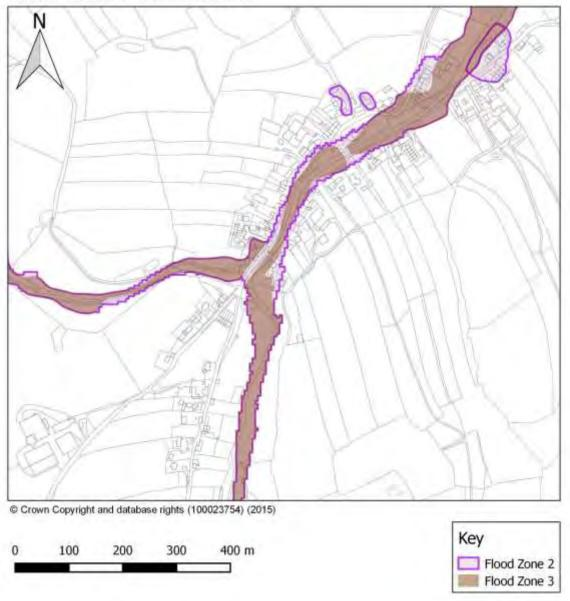
# Flood Map - Culgaith



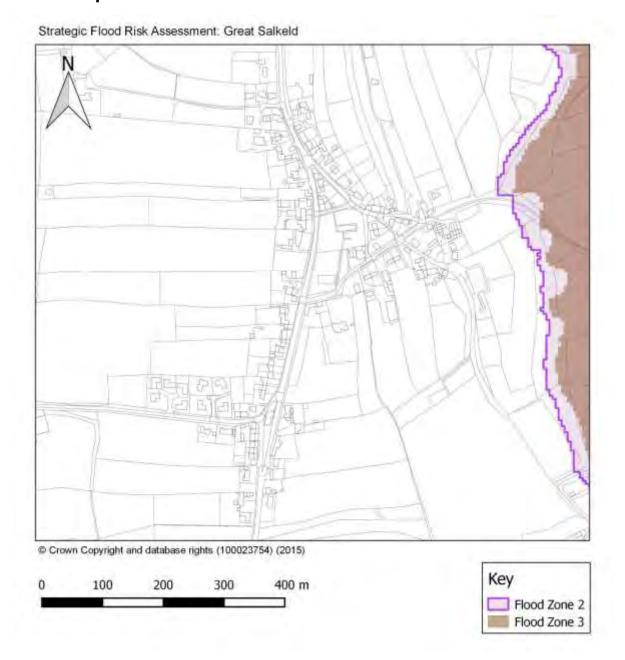


#### Flood Map - Great Asby

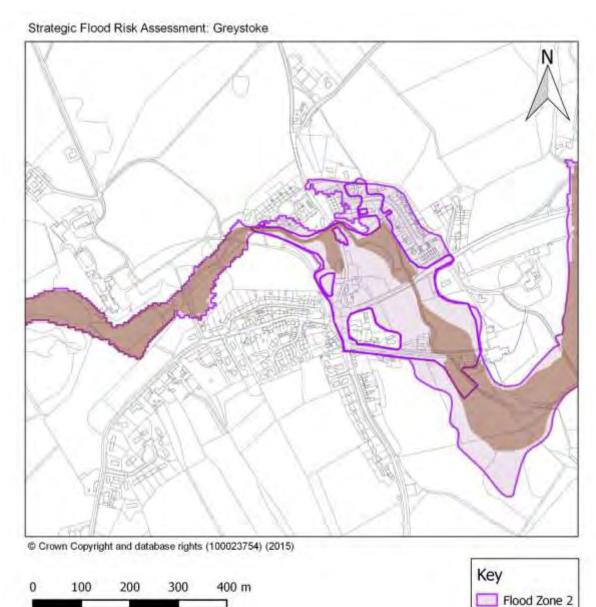




#### Flood Map - Great Salkeld



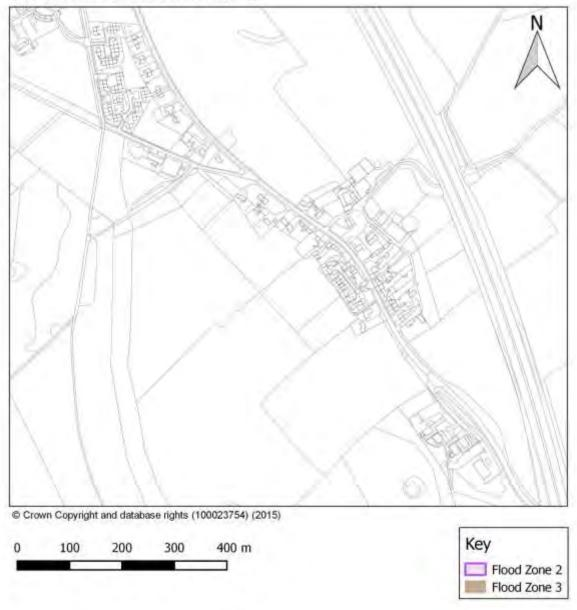
# Flood Map - Greystoke



Flood Zone 3

#### Flood Map - Hackthorpe



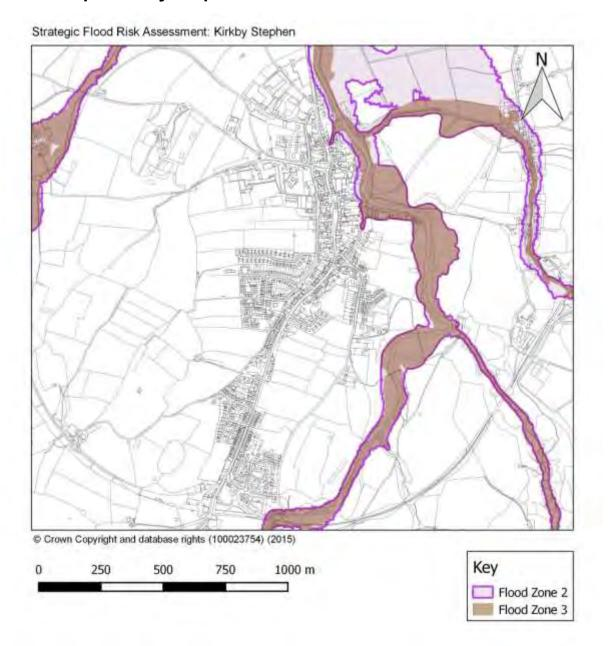


#### Flood Map - High Hesket

Strategic Flood Risk Assessment: High Hesket

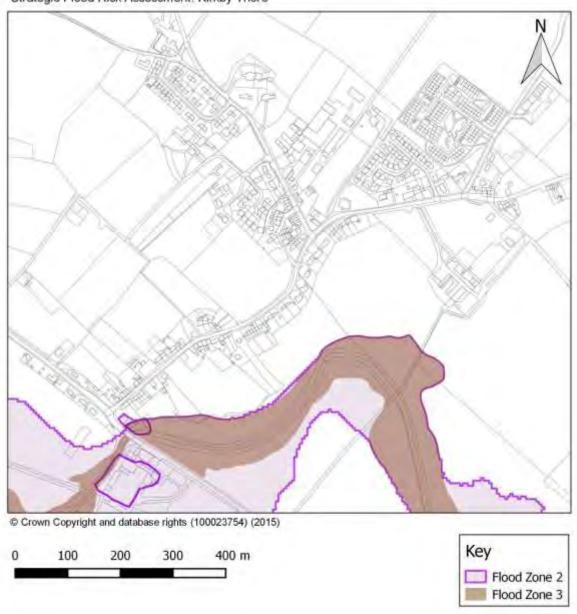


#### Flood Map - Kirkby Stephen

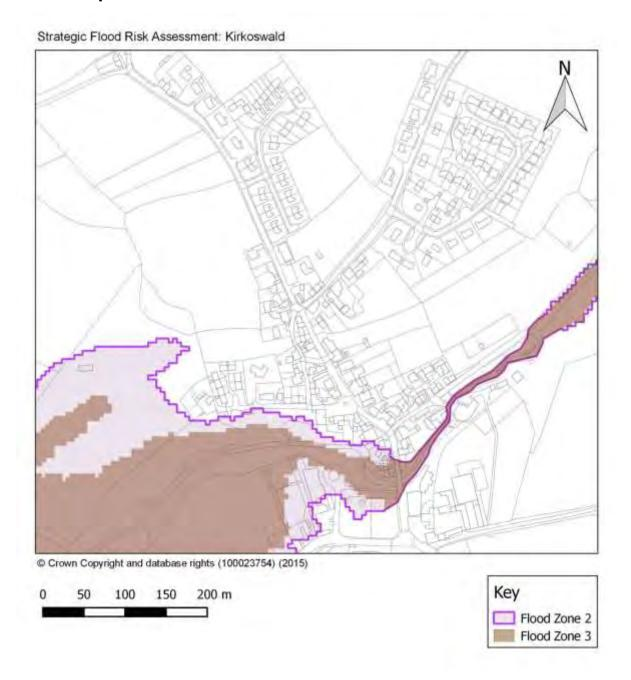


# Flood Map - Kirkby Thore

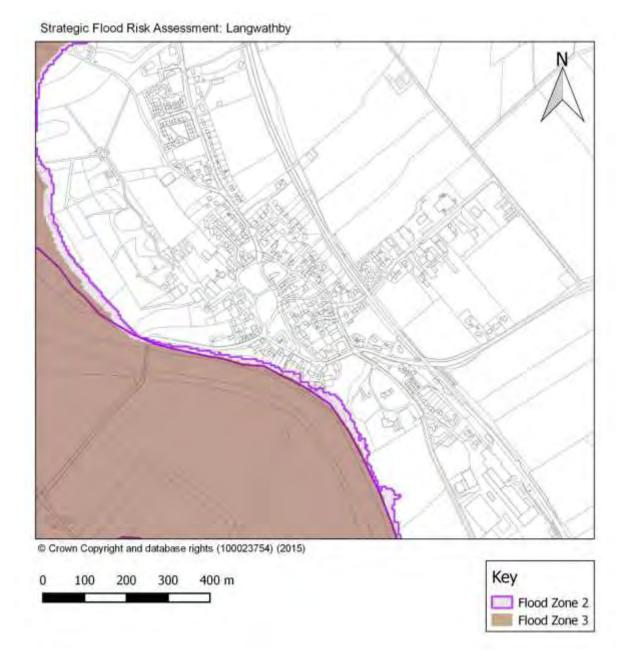




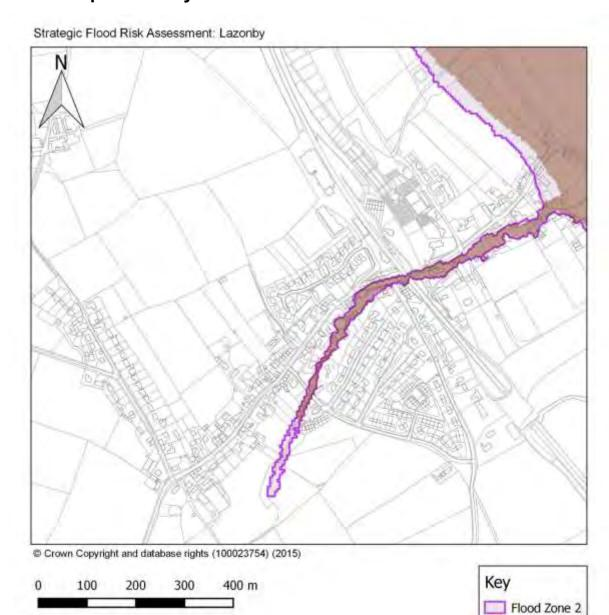
# Flood Map - Kirkoswald



#### Flood Map - Langwathby



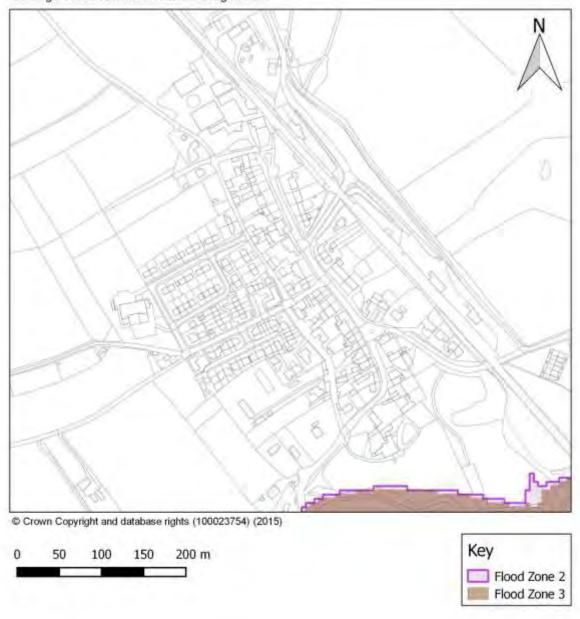
#### Flood Map - Lazonby



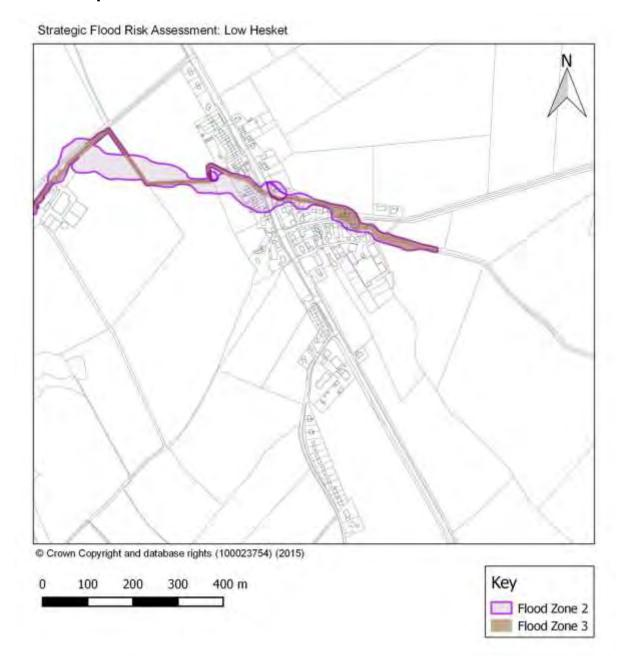
Flood Zone 3

#### Flood Map - Long Marton

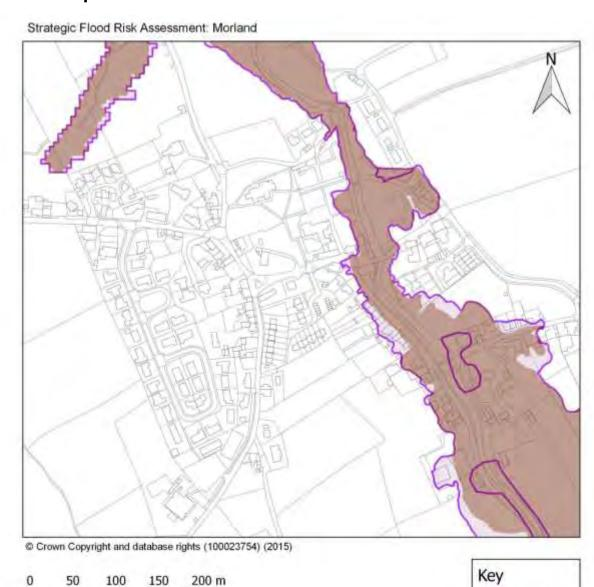




#### Flood Map - Low Hesket

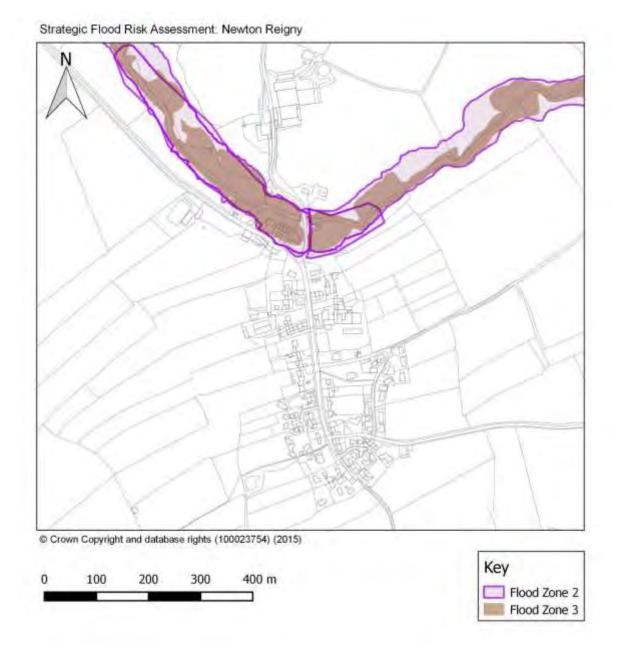


#### Flood Map - Morland

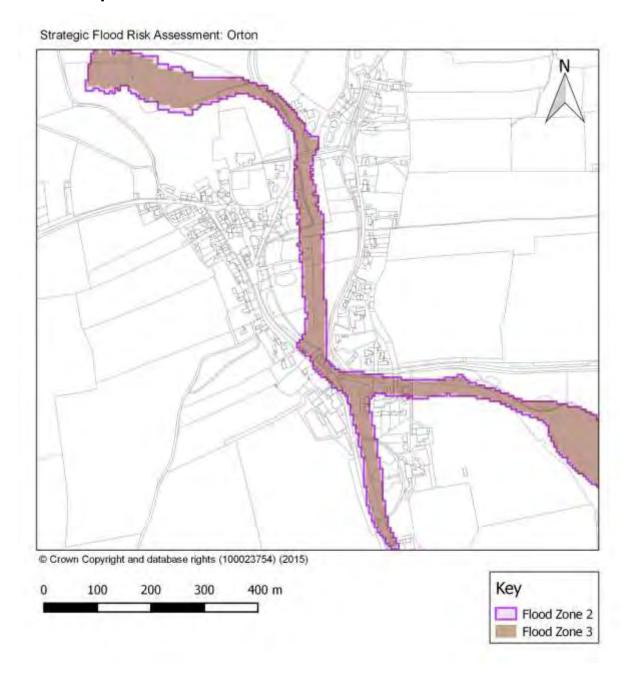


Flood Zone 2
Flood Zone 3

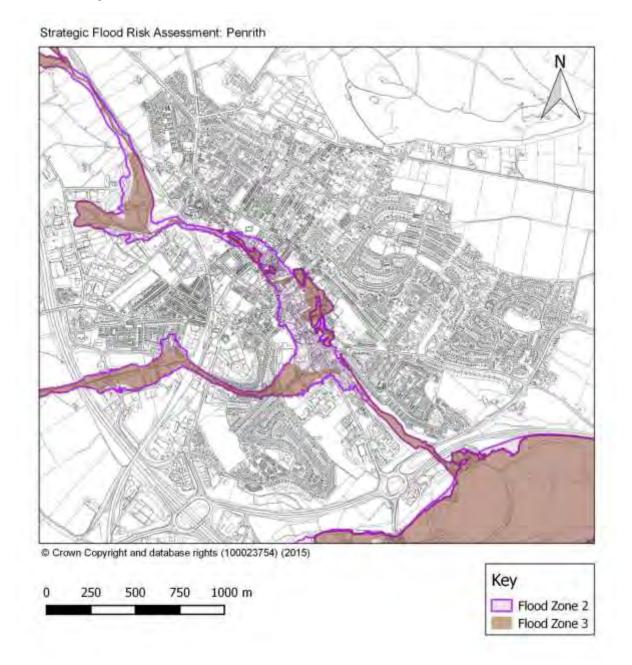
# Flood Map - Newton Reigny



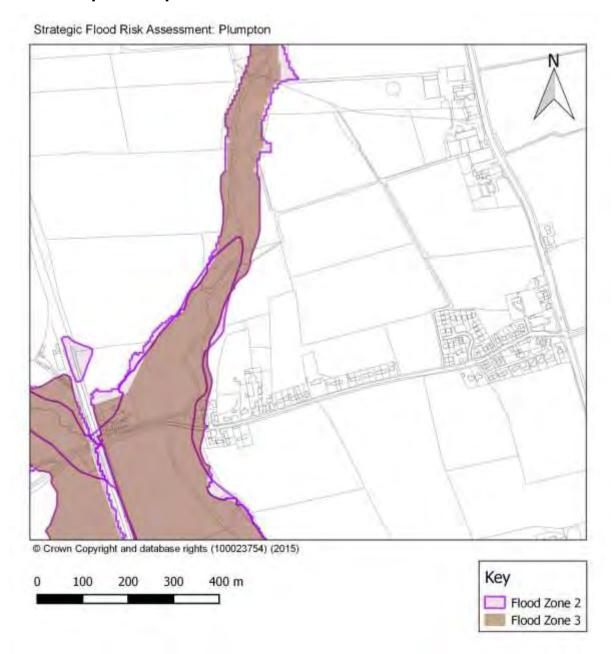
#### Flood Map - Orton



#### Flood Map - Penrith

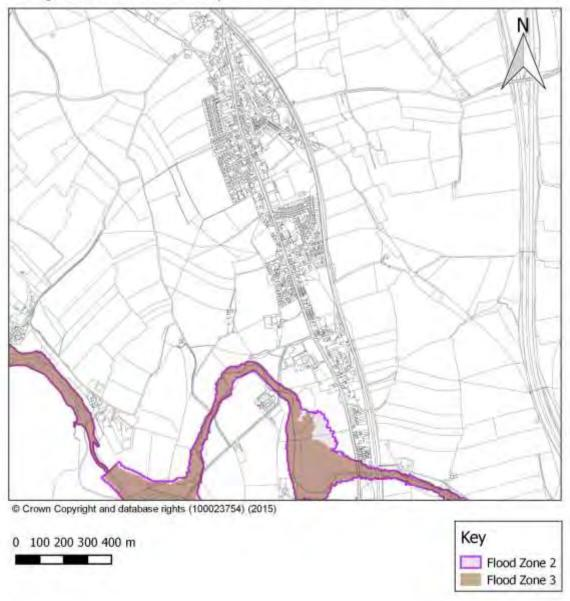


#### Flood Map - Plumpton

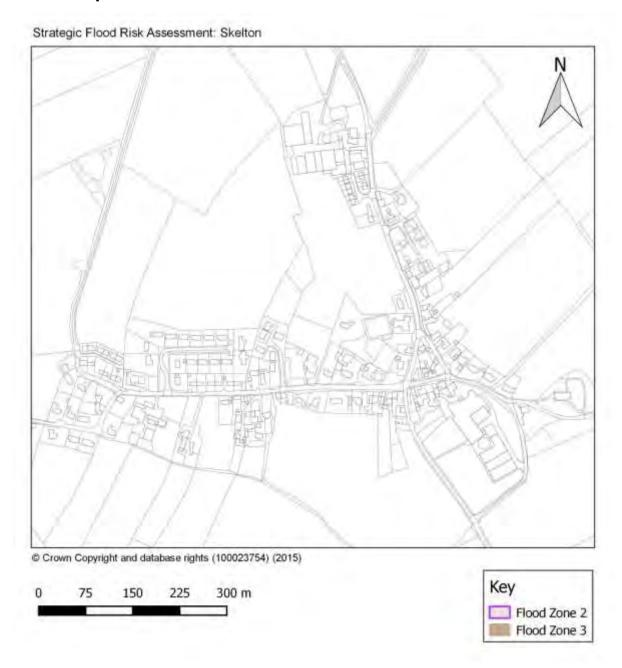


#### Flood Map - Shap



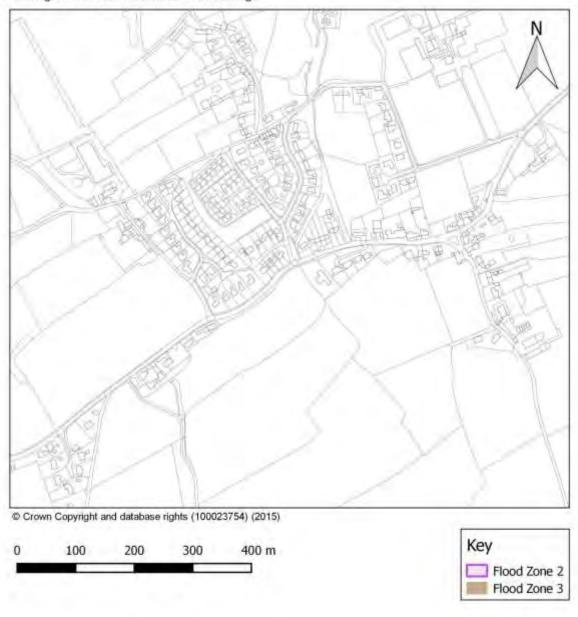


#### Flood Map - Skelton



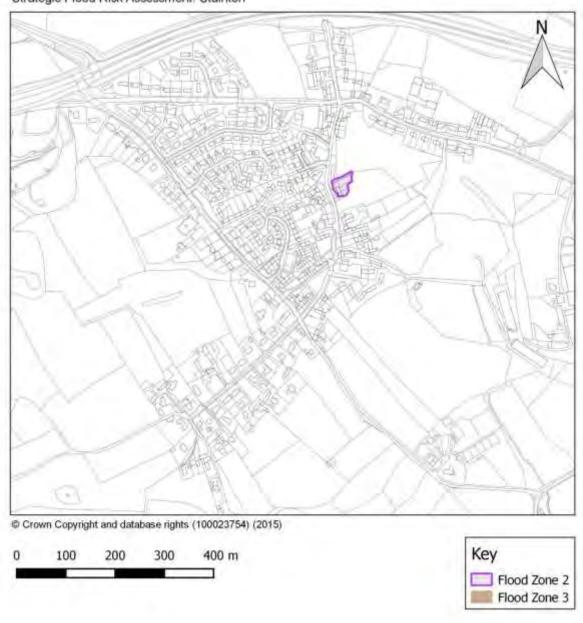
#### Flood Map - Sockbridge and Tirril



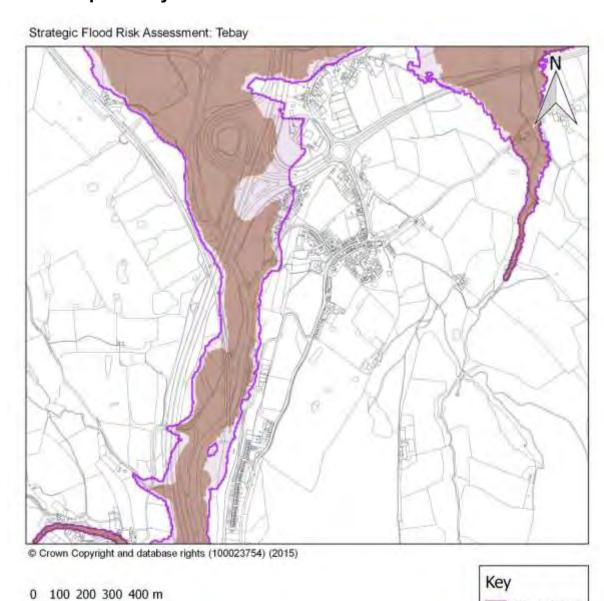


#### Flood Map - Stainton



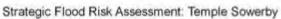


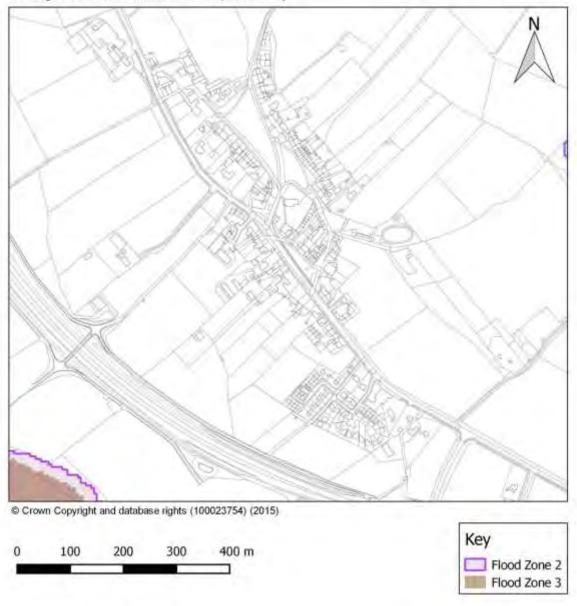
#### Flood Map - Tebay



Flood Zone 2
Flood Zone 3

#### Flood Map - Temple Sowerby





#### Flood Map - Warcop



