
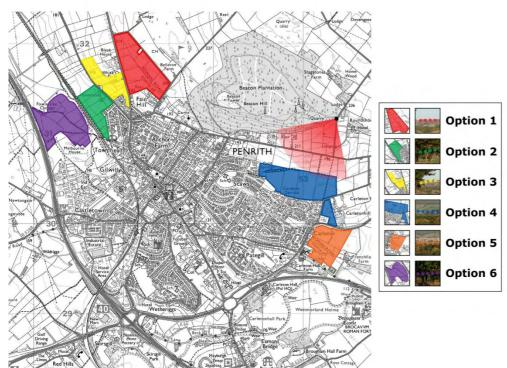
Viewpoint 8. Junction of Beacon Edge with Stagstones Road. (1.9km from Penrith Clock Tower)




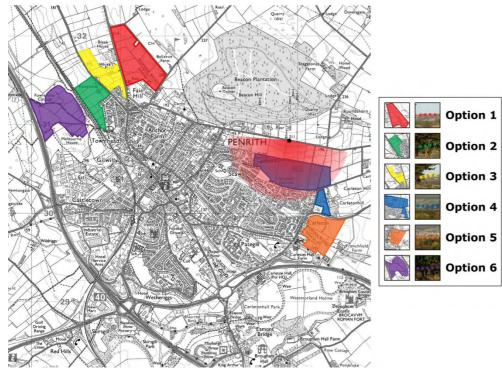


Penrith Housing Development Plan; Landscape and Visual Impact Assessment Appendix Page 22



Viewpoint 9. View from Beacon Edge. (1.5km from Penrith Clock Tower)



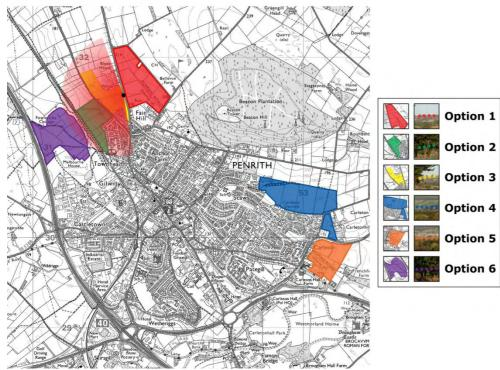


Penrith Housing Development Plan; Landscape and Visual Impact Assessment Appendix Page 23



Viewpoint 10. View from Inglewood Road (looking west). (1.6km from Penrith Clock Tower)





Penrith Housing Development Plan; Landscape and Visual Impact Assessment Appendix Page 24



Viewpoint 10. View from Inglewood Road (looking west). (1.6km from Penrith Clock Tower)



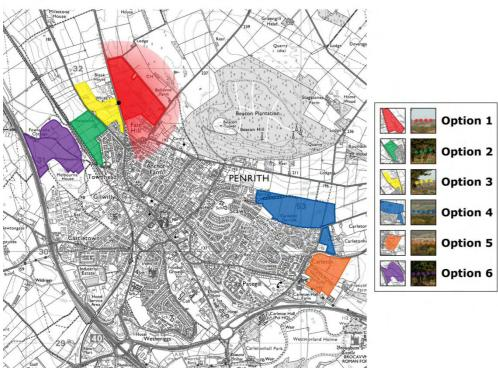


Penrith Housing Development Plan; Landscape and Visual Impact Assessment Appendix Page 25



Viewpoint 11. View from Inglewood Road (looking east). (1.5km from Penrith Clock Tower)





Penrith Housing Development Plan; Landscape and Visual Impact Assessment Appendix Page 26



Viewpoint 12. B5305 link road between A6 and M6 J41. (3.9km from Penrith Clock Tower)



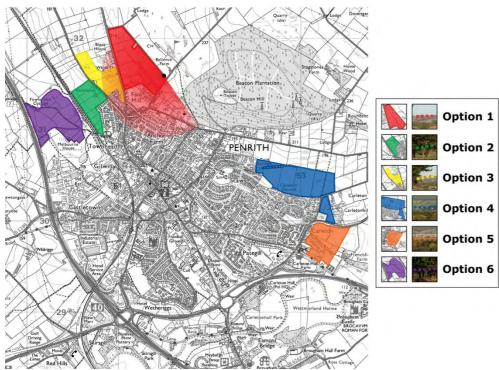






Viewpoint 13. Near junction of Green Lane and Salkeld Road. (1.5km from Penrith Clock Tower)



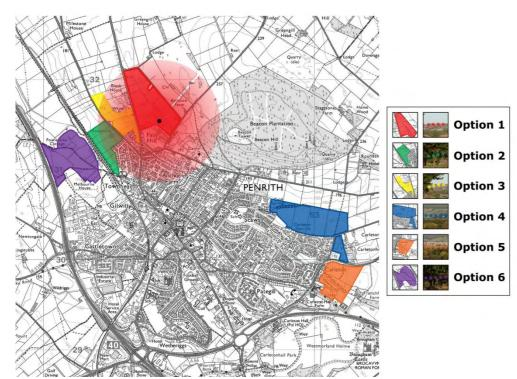


Penrith Housing Development Plan; Landscape and Visual Impact Assessment Appendix Page 28



Viewpoint 14. From near boundary of Option Area 1 with properties on Fair Hill. (1.4km from Penrith Clock Tower)





Penrith Housing Development Plan; Landscape and Visual Impact Assessment Appendix Page 29

