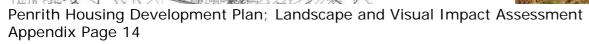
Viewpoint 1. View from High Dykes. (3.8km from Penrith Clock Tower)



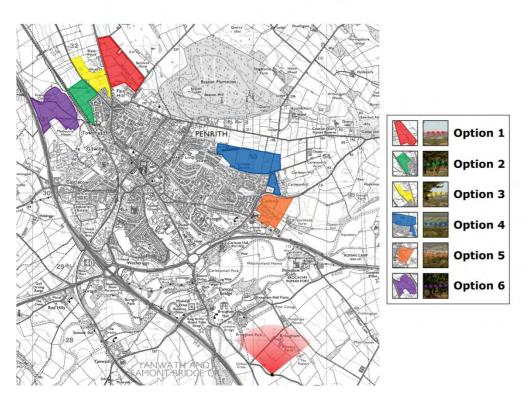






Viewpoint 2. View from near junction between A6 and unclassified road to Clifton. (2.9km from Penrith Clock Tower)





Penrith Housing Development Plan; Landscape and Visual Impact Assessment Appendix Page 15



Viewpoint 3. View from Brougham Castle. (2.8km from Penrith Clock Tower)



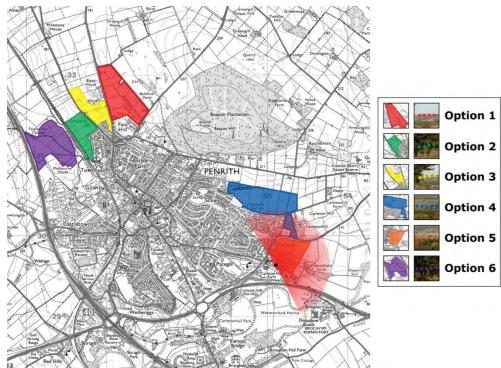






Viewpoint 4. View from Cross Keys Pub, Carleton Village. (1.5km from Penrith Clock Tower)



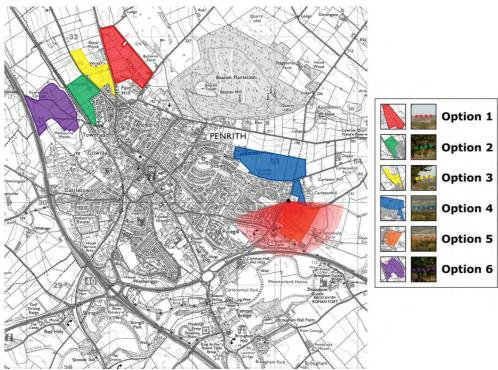


Penrith Housing Development Plan; Landscape and Visual Impact Assessment Appendix Page 17



Viewpoint 5. View from Junction of A686 and Carleton Hill Road. (1.6km from Penrith Clock Tower)



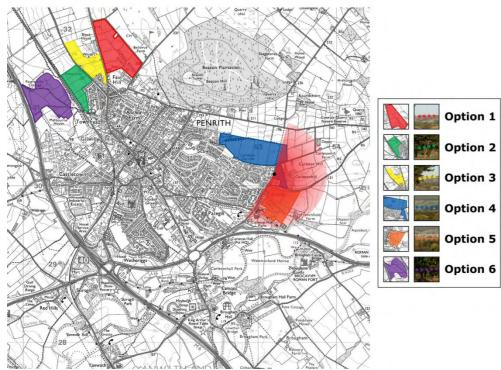


Penrith Housing Development Plan; Landscape and Visual Impact Assessment Appendix Page 18



Viewpoint 6. View from Carleton Hill Road (looking south). (1.6km from Penrith Clock Tower)



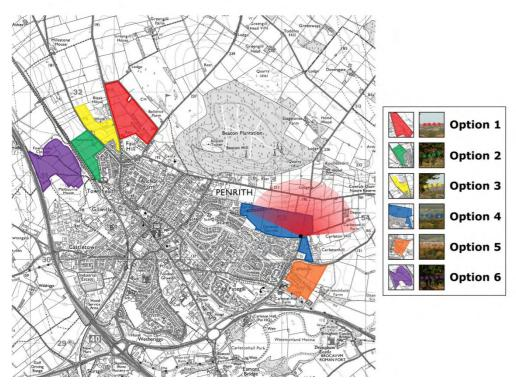


Penrith Housing Development Plan; Landscape and Visual Impact Assessment Appendix Page 19



Viewpoint 7. View from Carleton Hill Road (looking north). (1.6km from Penrith Clock Tower)



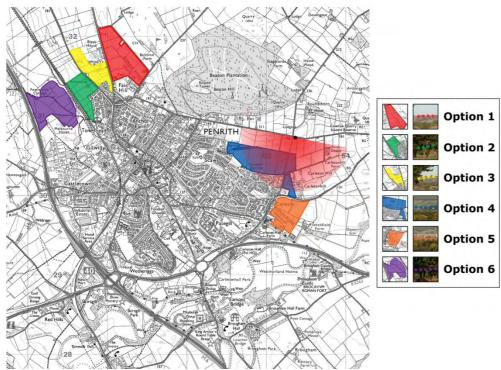


Penrith Housing Development Plan; Landscape and Visual Impact Assessment Appendix Page 20



Viewpoint 8. Junction of Beacon Edge with Stagstones Road. (1.9km from Penrith Clock Tower)




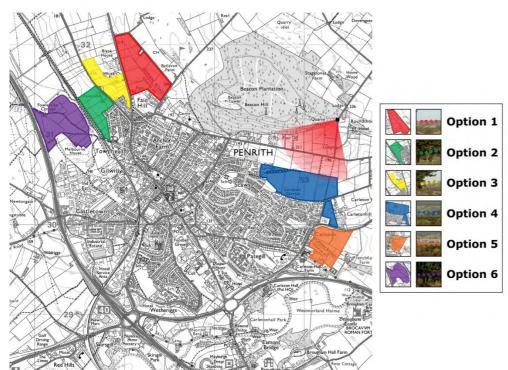


Penrith Housing Development Plan; Landscape and Visual Impact Assessment Appendix Page 21



Viewpoint 8. Junction of Beacon Edge with Stagstones Road. (1.9km from Penrith Clock Tower)





Penrith Housing Development Plan; Landscape and Visual Impact Assessment Appendix Page 22

