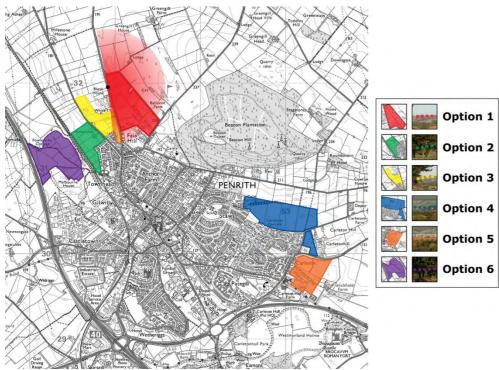
Viewpoint 15. Inglewood Road, to the north of Bleak House. (2km from Penrith Clock Tower)



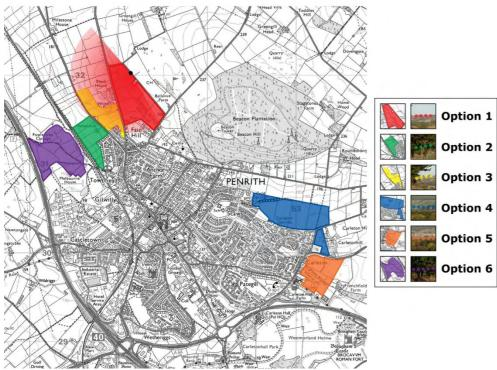


Penrith Housing Development Plan; Landscape and Visual Impact Assessment Appendix Page 30



Viewpoint 15. Inglewood Road, to the north of Bleak House. (2km from Penrith Clock Tower)



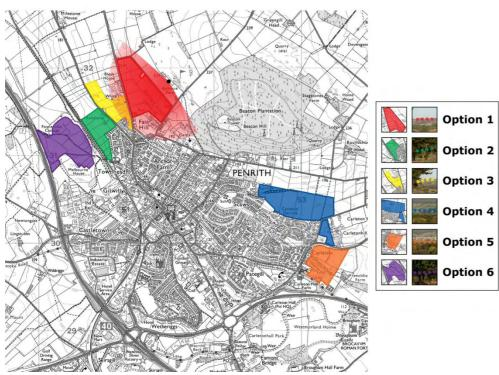


Penrith Housing Development Plan; Landscape and Visual Impact Assessment Appendix Page 31



Viewpoint 16. Penrith Golf Club. (1.7km from Penrith Clock Tower)





Penrith Housing Development Plan; Landscape and Visual Impact Assessment Appendix Page 32



Viewpoint 16. Penrith Golf Club. (1.7km from Penrith Clock Tower)





Penrith Housing Development Plan; Landscape and Visual Impact Assessment Appendix Page 33



Viewpoint 17. Kemplay Bank Roundabout. (1.1km from Penrith Clock Tower)





Penrith Housing Development Plan; Landscape and Visual Impact Assessment Appendix Page 34



Viewpoint 18. Approach Road to Center Parcs. (5.6km from Penrith Clock Tower)





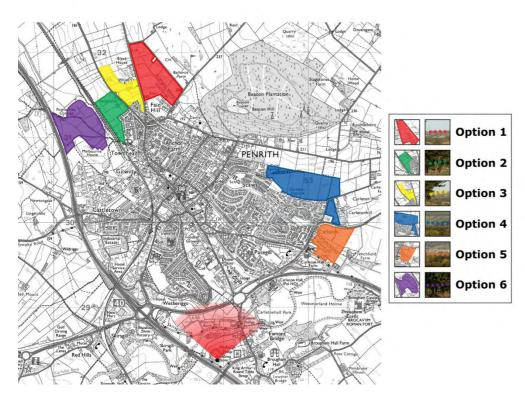


Penrith Housing Development Plan; Landscape and Visual Impact Assessment Appendix Page 35



Viewpoint 19. Mayburgh Henge. (1.7km from Penrith Clock Tower)



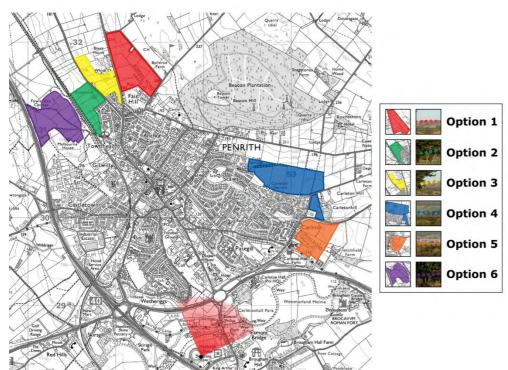


Penrith Housing Development Plan; Landscape and Visual Impact Assessment Appendix Page 36



Viewpoint 19. Mayburgh Henge. (1.7km from Penrith Clock Tower)



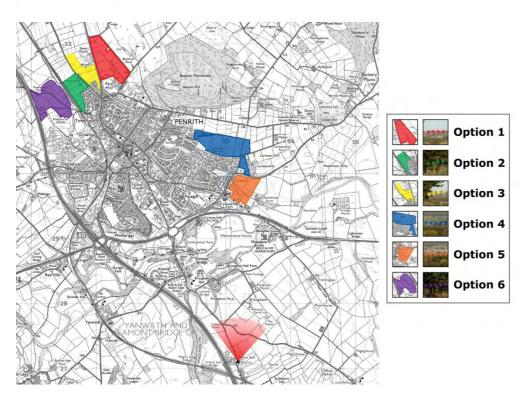


Penrith Housing Development Plan; Landscape and Visual Impact Assessment Appendix Page 37



Viewpoint 20. Clifton Church. (3.4km from Penrith Clock Tower)





Penrith Housing Development Plan; Landscape and Visual Impact Assessment Appendix Page 38

